

Community Hozord REDUCTION PROGRAM

RE DEPARTMEN⁻







 A Courtesy notice is mailed to all vacant parcel owners 30 days prior to the start of the annual abatement season.

• All clearance requirements are provided in the notice.



ROBERT SMITH 54321 CURE IN. JORENO VALLEY, CA. 92552







Disking is the preferred method.

It does not mean you will not have to do handwork to pass your inspection.







The following are considered the minimum standards for hazard abatement. It is always best to completely remove all weeds.

PARCELS THAT ARE LESS THAN 5 ACRES:

- All weeds must be cleared from parcel.
- *Disking is the preferred method.
- Disking must fully turn over the soil to bury the weeds/vegetation.
- Additional disking may be required if soil does not mix with weeds adequately.







Mowing or weed whacking may be acceptable, however, the use of such method(s) must have prior clearance from the Fire Prevention Division (be advised, property that is mowed may be subject to substantial re-growth and require additional abatement).







- If you mow the parcel without disking there is no guarantee that the parcel will pass.
- Mowing does not alleviate the contractor from removing fuel cuttings through haul off or disking.
- Mowing presents additional fire hazards (from sparks) and extra precautions must be taken in order to be done safely.
- Contact the Fire Prevention Bureau for direction on safety procedures while mowing.







NOTE: WHERE REGULATED BY THE FEDERAL ENDANGERED SPECIES ACT, DISKING PROHIBITED.

STATE GOVERNED AGENCIES

This notice does not authorize violation of the Federal Endangered Species Act or violation of other state or Federal laws or regulations. For information on dust control, contact South Coast Air Quality Management District at (909) 396-2000. For information on the alteration of a stream channel, wetland or irrigation, which may require a state or federal permit, contact the City's Planning Division at (951) 413-3206







Riverside County Habitat Conservation Agency (RCHCA) U.S. Fish and Wildlife Service (USFWS) California Department of Fish and Game (CDFG) to name a few










Contact the Air Quality Management District at (909) 306-2000 for dust control information in case your property abatement will produce migrant dust.









• DID YOU GO OVER THE LIST OF REQUIREMENTS?

• IS THE PARCEL PROPERLY ABATED TO THE SPECIFIC MORENO VALLEY REQUIREMENTS?





When You Finish A Parcel MAKE A CHECKLIST OF THESE ITEMS:

ARE ALL WEEDS AND DRY VEGETATION REMOVED?
DID YOU REMOVE THE CUTTINGS ON THE GROUND ?
DID THE PARCEL PERIMETERS GET CLEARED?
IS ANY NEEDED HANDWORK COMPLETED?
DID YOU LEAVE TRASH OR DEBRIS ON THE PARCEL
DID THE TREE BRANCHES GET TRIMMED AS REQUIRED?
ARE FIRE BREAKS PROVIDED ON PARCELS OVER 5 ACRES ON PERIMETERS AND CROSS CUTS?











- State of the art GIS (Graphic Information Systems) Mapping Technology is utilized by our Fire Inspectors for property/parcel identification.
- Most current
 Riverside County Tax
 Assessor Parcel
 Information utilized
 is used for noticing.


WHERE DREAMS SOAR







Non-compliant inspection results is a Notice of Violation which is sent to the parcel owner once inspection has been completed.









1. Handwork along perimeters: Removal of weeds/debris from parkway area and edge of street pavement to property; removal of concrete*, asphalt*, junk, trash, tires, etc.; disking more than once where soil has not adequately mixed with grass; disking twice where tumbleweeds exist.

SOMETHING TO KEEP IN MIND

2. Fire Officials may require additional abatement work to maximize fire hazard reduction. Owner may be held liable for costs associated with any Fire Suppression Services that occur on your property which result from dry vegetation or other types of combustible material.

*Contractor to verify removal with Fire Inspector







Parcels were disked by contractor but no handwork around the perimeter, Parcel is not completely abated.











Junk, trash, and debris left on parcel, and/or substantial regrowth of vegetation has occurred.





















































Removal of TREE LIMBS (BRANCHES)

To provide a minimum of an 8' clearance from ground to branches.

Note: Trees shall be trimmed so that there are no dead or overgrown branches within eight feet (8') from the ground. Trees less than twenty-four feet (24') shall be trimmed up 1/3 of the total height of the tree.

Trim to 8 feet from Ground







Parcels less than 5 acres in size
Parcels over 5 acres in size
Agricultural properties
Hillside Residential Properties
State Governed Agency Properties





FOR PARCELS 5 ACRES







- Parcel has been mowed but cuttings remain on the ground, THIS WILL NOT PASS.
- Fuel is still present that presents a fire hazard.
- Tree has not been trimmed up 8 feet from ground.







DISKING INCOMPLETE





PROPERTY 5 ACRES OR MORE





•100 foot minimum fire break around perimeter

•200 foot minimum firebreak along any residential developments

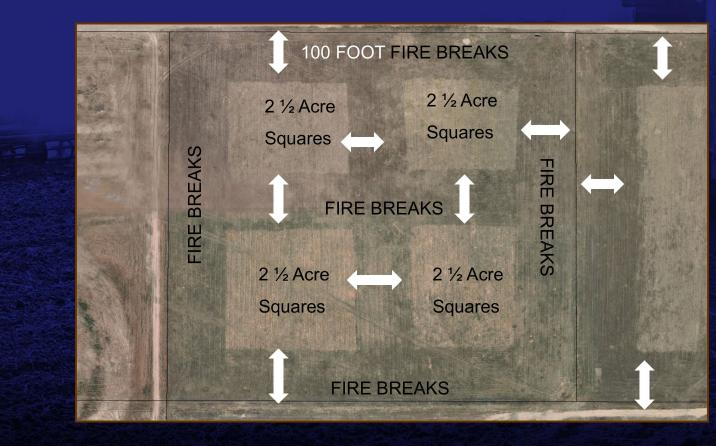
•100 foot minimum crosscut firebreaks

 Applied so that no remaining un-cleared portion of the property is greater than 2.5 acres.





100 foot minimum fire break along the perimeter(s)







EXAMPLE OF COMPLIANT PROPERTY









200 Feet FIRE BREAK ALONG ANY RESIDENTIAL DEVELOPMENT













Image: White State of the state of the

- Structures must have a 100 foot clearance from any flammable/combustible materials or dry vegetation.
- Minimum 100 foot firebreak from heavy vegetation.
- Minimum 30 foot clearance from any mature tree trunk.


























100 ft. from Improved Property

30 ft. foot fire break

30 ft.

foot fire

break







CROP HARVESTING IS REQUIRED TO BE COMPLETED BY JULY 1







- Cuttings left on top of the soil, dry vegetation (fuel) still poses a fire hazard.
- Soil not turned over, weeds and dry vegetation were not buried, handwork not done.
- Contractor will be asked to re-disk the parcel or it will be assigned to City abatement contractor for full abatement.







- Step 1) A Courtesy Notice is mailed to parcel owners of undeveloped properties using most current address from County Tax Assessor records 30 days before inspections start.
- Step 2) Fire Department parcel assessments BEGIN (Hazard Reduction Inspections).
- Step 3) Parcels found to be non-compliant with Moreno Valley Abatement Standards will be issued a Notice of Violation. Parcel owners will have 15 calendar days to voluntarily comply. Notice of Violation will be sent via certified mail.
- Step 4) Fire Inspectors will conduct a re-inspection on parcels after the voluntary compliance date referenced on Notice of Violation issued to property owners.







FINAL INSPECTIONS PERFORMED

Any parcels found to be noncompliant at the time of the reinspection will be forwarded to City Abatement Contractor for abatement as submitted by the city.









The following fees will be assessed to all non-compliant parcels that are force abated by the City Contractor:

- The actual cost of abatement as submitted by the city contractor based on contractual agreement with the City of Moreno Valley.
- \$150 Inspection Fee for Initial and subsequent parcel assessment.
- \$240.00 Administrative Fee for processing all documents, notices and liens.
- \$70.15 Riverside County Processing Fee.
- \$16.00 Special Districts Fixed Charge Levy Admin Fee.
- Fees only charged to those parcels where city abatement contractors perform work when parcels do not meet city abatement requirements.





THANK YOU FOR YOUR PARTICIPATION IN OUR HAZARD ABATEMENT PROGRAM

City of Moreno Valley **FIRE PREVENTION BUREAU** (951) 413-3370

Questions:

HAZARD REDUCTION Hotline (951) 413-3381



